

November 2015 Draft/Proposed Service Changes

- Regional Mobility Grant Express Service
- Minor timepoint adjustments
- Routing changes
- Addition trips to routes; 1, 3, 5, 6 & 7

Route 1 Proposed Changes

- Increase frequency of service; additional trips will be express routes that will run along Hwy 3 only.
- Minor timepoint adjustments.
- No longer serve Mason Benson & Anthony Rd as a deviation. Will be served via DAR
- Regular Route 1's will serve Grapeview Loop
 Rd, all Express Route 1's will serve Hwy 3 only,

Route 1 Proposed Timetable

WEEKDAYS | ROUTE 1

	Shelton to Belfair					
		Monday	- Friday	ı		
Wallace Kneeland @ Walmart	Transit-Community Center (T-CC)	Pickering Rd Park & Ride	Grapeview Fire Station	Port of Allyn Hwy 3& Drum St	Belfair Assembly of God Park & Ride	NE Old Clifton Ln @ Bill Hunter Park
0	2	€	4	6		6
	4:50RX	5:05	9	5:18	5:26	5:30
5:25			 5:58		5:26	
5:25 	4:50RX	5:05		5:18	5:26	5:30
5:25 	4:50RX 5:30	5:05 5:45	5:58	5:18 6:08	5:26 	5:30 6:23
5:25 	4:50RX 5:30 6:40	5:05 5:45 6:55	5:58 7:08	5:18 6:08 7:18	5:26 	5:30 6:23 7:33
5:25 	4:50RX 5:30 6:40 8:00	5:05 5:45 6:55 8:15	5:58 7:08 8:28	5:18 6:08 7:18 8:38	5:26 	5:30 6:23 7:33 8:53
5:25 	4:50RX 5:30 6:40 8:00 10:30	5:05 5:45 6:55 8:15 10:45	5:58 7:08 8:28 10:58	5:18 6:08 7:18 8:38 11:08	 	5:30 6:23 7:33 8:53 11:23
5:25 	4:50RX 5:30 6:40 8:00 10:30 1:50	5:05 5:45 6:55 8:15 10:45 2:05	5:58 7:08 8:28 10:58 2:18	5:18 6:08 7:18 8:38 11:08 2:28	 	5:30 6:23 7:33 8:53 11:23 2:43

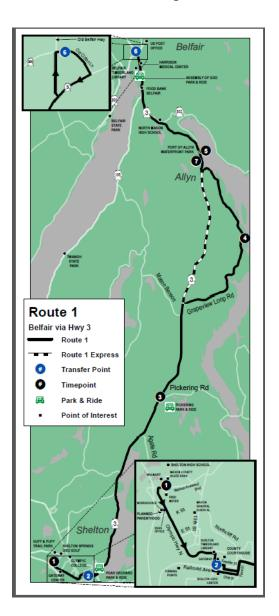
Belfair to Shelton					
	Mon	day - Frid	day		
NE Old Clifton Ln @ Bill Hunter Park	Hwy 3 & Austin Rd @ Allyn Center	Grapeview Fire Station	Pickering Rd Park & Ride	Transit-Community Center (T-CC)	
6	0	9	€	0	
_		_	_	_	
5:10RX	5:20		5:35	5:50	
5:10RX	5:20		5:35	5:50	
5:10RX 6:50	5:20 7:00	7:07	5:35 7:23	5:50 7:43	
5:10RX 6:50 8:05	5:20 7:00 8:15	7:07 8:22 10:47	5:35 7:23 8:38	5:50 7:43 8:58	
5:10RX 6:50 8:05 10:30	5:20 7:00 8:15 10:40	7:07 8:22	5:35 7:23 8:38 11:03	5:50 7:43 8:58 11:23	
5:10RX 6:50 8:05 10:30 11:45X	5:20 7:00 8:15 10:40 11:55	7:07 8:22 10:47	5:35 7:23 8:38 11:03 12:10	5:50 7:43 8:58 11:23 12:25	
5:10RX 6:50 8:05 10:30 11:45X 1:05	5:20 7:00 8:15 10:40 11:55 1:15	7:07 8:22 10:47 1:22 3:42	5:35 7:23 8:38 11:03 12:10 1:38	5:50 7:43 8:58 11:23 12:25 1:58	
5:10RX 6:50 8:05 10:30 11:45X 1:05 3:25	5:20 7:00 8:15 10:40 11:55 1:15 3:35	7:07 8:22 10:47 1:22 3:42	5:35 7:23 8:38 11:03 12:10 1:38 3:58	5:50 7:43 8:58 11:23 12:25 1:58 4:18	
5:10RX 6:50 8:05 10:30 11:45X 1:05 3:25 4:55RX	5:20 7:00 8:15 10:40 11:55 1:15 3:35 5:05	7:07 8:22 10:47 1:22 3:42	5:35 7:23 8:38 11:03 12:10 1:38 3:58 5:20	5:50 7:43 8:58 11:23 12:25 1:58 4:18 5:35	

SATURDAYS | ROUTE 1

Shelton to Belfair Saturday Service					
Wallace Kneeland @ Walmart	munity c) d um St on Ln				
0	2	€	0	6	6
6:35	6:40	6:55	7:08	7:18	7:33
	10:30	10:45	10:58	11:08	11:23
	4:45	5:00	5:13	5:23	5:38

Belfair to Shelton					
	Satu	ırday Sei	vice		
NE Old Clifton Ln @ Bill Hunter Park	Hwy 3 & Austin Rd @ Allyn Center	Grapeview Fire Station	Pickering Rd Park & Ride	Transit-Community Center (T-CC)	
6	0	9	•	2	
8:05	8:15	8:22	8:38	8:58	
1:05	1:15	1:22	1:38	1:58	
7:20	7:30	7:37	7:53	8:13	

Route 1 Proposed Map



Route 2 Proposed Changes

- Reroute to serve Airport Grocery, Wallace Kneeland and Olympic Hwy North.
- No longer serve Brockdale Road.
- Minor timepoint adjustments for better connections with other routes.

Route 2 Proposed Timetable

WEEKDAYS | ROUTE 2 SATURDAYS | ROUTE 2

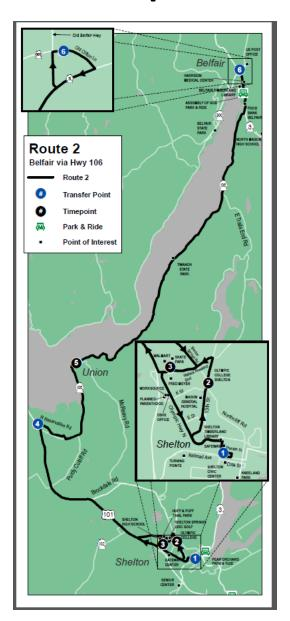
	Shelton to Belfair				
		Monday	- Frida	y Service	2
Transit-Community Center (T-CC)	North 13th St @ Olympic College	Walmart @ Wallace Kneeland	Hwγ101 @TwinTotems	State Route 106 & E Mcreavy Rd	NE Old Clifton Rd @ Bill Hunter Park
0	0	9	0	6	6
6:40	6:43	6:45	7:03	7:10	7:45
			9:55	10:02	10:05
12:30	12:35	12:40	1:00	1:10	1:40
			4:05	4:15	4:45

Belfair to Twin Totems					
IV	londay	- Frida	y Servi	ce	
NE Old Clifton Ln @ Bill Hunter Park	State Route 106 & Mcreaw	Hwy 101 @Twin Totems	Wallace Kneeland @ Walmart	Transit-Community Center (T-CC)	
6	6	4	₿	0	
9:15	9:45	9:52			Т
3:20	3:50	3:57			Т

	Shelton to Belfair				
		Satu	ırday Sei	rvice	
Transit-Community Center (T-CC)	North 13th St @ Olympic College	Walmart @ Wallace Kneeland	Hwy 101 @Twin Totems	State Route 106 & E Mcreavy Rd	NE Old Clifton Ln @ Bill Hunter Park
0	0	8	0	6	6
6:40	6:43	6:45	7:03	7:10	7:45
12:30	12:35	12:40	1:00	1:10	1:40

	Belfair to Shelton				
	Sati	urday S	ervice		
NE Old Clifton Ln @ Bill Hunter Park	State Route 106 & Mcreaw	Hwy 101 @Twin Totems	Walmart @ Wallace Kneeland	Transit-Community Center (T-CC)	
6	9	0	8	•	
9:15	9:45	9:52	10:07	10:17	
3:20	3:50	3:57	4:13	4:23	

Route 2 Proposed Map



Route 3 Proposed Changes

- Increase frequency of service; additional trips will be express service and will run along Hwy 3 to the Ferry Terminal in Bremerton.
- Minor timepoint adjustments for better connections with the Ferry.

Route 3 Proposed Timetable

WEEKDAYS | ROUTE 3

SATURDAYS | ROUTE 3

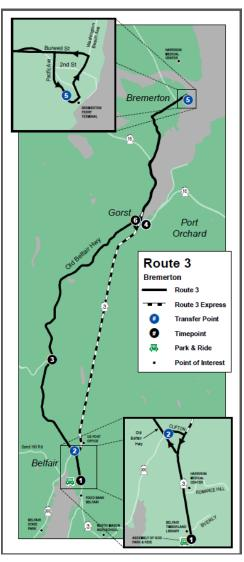
Belfair to Bremerton				
M	onday -	Friday	Servio	e
Belfair Assemblγ of God Park & Ride	NE Old Clifton Ln @ Bill Hunter Park	Old Belfair Hwy @ Bear Creek Store	Hwy3 @Sindair Plaza	Bremerton Ferry Terminal
0	2	€	9	9
4:10RX	4:12			4:35
	5:30	3	3	6:10
	6:30	3	3	7:05
	7:50	3	3	8:25
	9:00))))))))) 	9:35
	1035X			11:00
	11:30)	3	12:05
	1:55)	3	2:30
	3:30)	3	4:05
	4:45)	3	5:20
	5:55)	3	6:30

Bremerton to Belfair Monday - Friday Service					
Bremerton Ferrγ Terminal	Gorst / Hwy 3 @ Jimmy D's	Old Belfair Hwγ @ Bear Creek Store	NE Old Clifton Ln @ Bill Hunter Park		
6	0	€	2		
4:40RX			5:10		
6:15	3	3	6:50		
7:20	3)	7:55		
8:40	3	3	9:15		
9:40	3	3	10:15		
11:10X			11:35		
12:20	3	3	12:55		
			ı I		
2:40	3	3	3:10		
2:40 4:10	3	3	3:10 4:55		
)	3	I I		

Belfair to Bremerton					
Sa	iturday	/ Servi	ce		
NE Old Clifton Ln @ Bill Hunter Park	Old Belfair Hwy @ Bear Creek Store	Hwy 3 @ Sinclair Plaza	Bremerton Ferry Terminal		
©	©	3	6		
7:50	1	נ	8:25		
11:30	נ)	12:05		
1:55	נ)	2:30		
5:55	1)	6:30		

Bremerton to Belfair					
Sa	turday	/ Servi	ce		
Bremerton Ferry Terminal	Gorst / Hwy 3 @ Jimmy D's	Old Belfair Hwy @ Bear Creek Store	NE Old Clifton Ln @ Bill Hunter Park		
9	©	۵	©		
8:40	3)	9:15		
12:20	נ)	12:55		
2:40	נ)	3:15		
6:45	1)	7:20		

Proposed Route 3 Map



Route 5 Proposed Changes

- Minor timepoints adjustments; 2 minutes later on all trips Monday through Saturday.
- Added two trips Monday through Friday; one a modified route to serve Turner Ave, Cascade Rd and Fairmont Cove Apartments and one regular trip, to get to T-CC to make positive connections with other routes.

Route 5 Draft/Proposed Timetable

WEEKDAYS & SATURDAYS | ROUTE 5

	Shelton - South Loop									
	Monday - Saturday Service									
Transit-Community Center (T-CC)	North 13th St @ Olympic College	Olympic Hwy N @ Gateway Center	Transit-Community Center (T-CC)	14th & Turner	Cascade Ave & Olympic Hwy S	Transit-Community Center (T-CC)				
0	0	•	0	0	6	0				
			6:00	6:06	6:13	6:26				
7:02	7:11	7:19	7:26	7:32	7:39	7:52				
8:02	8:11	8:19	8:26	8:32	8:39	8:52				
9:02	9:11	9:19	9:26	9:32	9:39	9:52				
10:02	10:11	10:19	10:26	10:32	10:39	10:52				
11:02	11:11	11:19	11:26	11:32	11:39	11:52				
12:02	12:11	12:19	12:26	12:32	12:39	12:52				
1:02	1:11	1:19	1:26	1:32	1:39	1:52				
2:02	2:11	2:19	2:26	2:32	2:39	2:52				
3:02	3:11	3:19	3:26	3:32	3:39	3:52				
4:02	4:11	4:19	4:26	4:32	4:39	4:52				
5:02	5:11	5:19	5:26	5:32	5:39	5:52				
6:02	6:11	6:19	6:26	6:32	6:39	6:52				
7:02	7:11	7:19	7:26	7:32	7:39	7:52				
8:02	8:1	8:19	8:26	8:32	8:39	8:52				

Route 6 Proposed Changes

- Increased frequency of service; additional Express trips to Olympia and back.
- Minor timepoint adjustments.
- Route 6A that will get riders from Cascade and Cole Rd Park & Ride to connect with the Express route at the Kamilche Transit Center.

Route 6 Draft/Proposed Timetables

WEEKDAYS | ROUTE 6

WEEKDAYS	RO	UT	E 6

	Shelton to Olympia									
Monday - Friday Service										
Wallace Kneeland @ Walmart	Transit-Community Center (T-CC)	Cascade Ave & Olympic Hwy S	Hwy 3 & SE Craig Rd Cole Rd Park & Ride	Kamilche Transit Center	SteamboatIsland	Capital Mall	Olympia Transit Center			
0	2	€	0	6	0	0	8			
_	5:10RX	_	_	5:25	_	_	5:50			
5:25	5:30	5:35	5:40	5:50	נ		6:30			
	6:00RX			6:15	נ		6:40			
6:10	6:15	6:20	6:25	6:35	_	_	7:10			
-	7:30A	7:35	7:40	7:50		-	-			
	7:45X			8:00	_		8:25			
	8:30	8:35	8:40	8:50	נ		9:25			
	9:30	9:35	9:40	9:50	נ		10:25			
	10:35	10:40	10:45	10:55	נ	11:15	11:30			
	11:35	11:40	11:45	11:55	נ	12:15	12:30			
	12:35	12:40	12:45	12:55	נ	1:15	1:30			
	1:35	1:40	1:45	1:55	נ	2:15	2:30			
	2:35	2:40	2:45	2:55	נ	3:15	3:30			
	3:35	3:40	3:45	3:55	נ	4:15	4:30			
	4:10X			4:25			4:50			
	4:35	4:40	4:45	4:55	נ	5:15	5:30			
-	5:10RX	_	_	5:25		-	5:50			
-	5:35	5:40	5:45	5:55	נ	6:15	6:30			
	6:35	6:40	6:45	6:55	נ	7:15	7:30			

^{3 =} Call request required for pick-up

		Olymp	ia to Sh	elton		
	N	1onday	- Friday	Service	:	
Olympia Transit Center	SteamboatIsland	Kamilche Transit Center	Hwy3& SE Craig Rd Cole Rd Park & Ride	Cascade Ave & Olympic HwyS	Transit-Community Center (T-CC)	Bell Ln @ Kneeland Plaza
8	6	6	9	€	2	Ø
5:50RX)	6:15		-	6:35	
6:35	נ	7:00	7:05	7:10	7:20	
6:55X	-	7:20	_	-	7:40	-
7:20)	7:45	7:50	7:55	8:05	
		7:50X	_		8:05	
8:35	3	9:00	9:05	9:10	9:20	
9:30	3	9:55	10:00	10:05	10:15	
10:30)	10:55	11:00 11:05		11:15	
11:35)	12:00	12:05	12:10	12:20	
12:35)	1:00	1:05	1:10	1:20	
1:35)	2:00	2:05	2:10	2:20	
2:35)	3:00	3:05	3:10	3:20	
3:35X		4:00			4:20	
4:35	3	5:00	5:05	5:10	5:20	
5:10X		5:35			5:50	
5:35)	6:00	6:05	6:10	6:20	
6:05X	-	6:30		-	6:45	
6:35	3	7:00	7:05	7:10	7:20	
7:40)	8:05	8:10	8:15	*8:20	8:25

I = Call request required for pick-up

X = Express Service

RX = Regional Express

X = Express Service – Runs out Railroad to Hwy

RX = Regional Express

Route 7 Proposed Changes

- Minor timepoint adjustments; 3 minutes earlier on all trips Monday through Saturday.
- Added two trips Monday through Friday; to better connect riders with other routes.

Route 7 Draft/Proposed Timetable

WEEKDAYS | ROUTE 7

Shelton - North Loop									
Monday - Friday Service									
Transit-Community Center (T-CC)	Shelton Springs Rd @ Airport Grocery	Olympic Hwy N @ Gateway Center	North 13th St @ Olympic College	Johns Prairie Rd & Johns Ct	Oak Park @ Fir Drive	Wallace Kneeland @ Walmart	Transit-Community Center (T-CC)		
0	0	€	0	6	6	0	0		
5:27	5:35	5:44	5:52	5:55	6:01	6:08	6:22		
6:27	6:35	6:44	6:52	6:55	7:01	7:05	7:22		
7:27	7:35	7:44	7:52	7:55	8:01	8:08	8:22		
8:27	8:35	8:44	8:52	8:55	9:01	9:08	9:22		
9:27	9:35	9:44	9:52	9:55	10:01	10:08	10:22		
10:27	10:35	10:44	10:52	10:55	11:01	11:08	11:22		
11:27	11:35	11:44	11:52	11:55	12:01	12:08	12:22		
12:27	12:35	12:44	12:52	12:55	1:01	1:08	1:22		
1:27	1:35	1:44	1:52	1:55	2:01	2:08	2:22		
2:27	2:35	2:44	2:52	2:55	3:01	3:08	3:22		
3:27	3:35	3:44	3:52	3:55	4:01	4:08	4:22		
4:27	4:35	4:44	4:52	4:55	5:01	5:08	5:22		
5:27	5:35	5:44	5:52	5:55	6:01	6:08	6:22		
6:27	6:35	6:44	6:52	6:55	7:01	7:08	7:22		
7:27	7:35	7:44	7:52	7:55	8:01	8:08	8:22		

SATURDAYS | ROUTE 7

	Shelton - North Loop								
		S	aturda	y Servi	e				
Transit-Community Center (T-CC)	Shelton Springs Rd @ Airport Grocery Olympic Hwy N @ Gateway Center North 13th St @ Olympic College Johns Prairie Rd & Johns Ct Oak Park @ Fir Drive Wallace Kneeland @ Walmart Transit-Community								
0	0	©	4	9	6	0	•		
8:27	8:35	8:44	8:52	8:55	9:01	9:08	9:22		
9:27	9:35	9:44	9:52	9:55	10:01	10:08	10:22		
11:27	11:35	11:44	11:52	11:55	12:01	12:08	12:22		
1:27	1:35	1:44	1:52	1:55	2:01	2:08	2:22		
2:27	2:35	2:44	2:52	2:55	3:01	3:08	3:22		
4:27	4:35	4:44	4:52	4:55	5:01	5:08	5:22		
5:27	5:35	5:44	5:52	5:55	6:01	6:08	6:22		
7:27	7:35	7:44	7:52	7:55	8:01	8:08	8:22		

Route 8 Proposed Changes

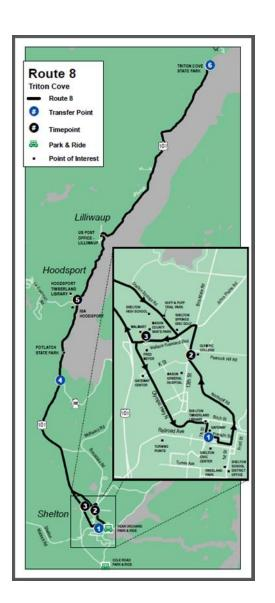
- Route 8 will end at the Triton Cove State Park and will return from the Triton Cove State Park.
- Adjusted timepoint due to the new ending location.
- From Triton Cove State Park reroute onto Shelton Springs Rd, Wallace Kneeland and Olympic Hwy N.
- We are working with Jefferson Transit to make positive connections at Triton Cove State Park.

Route 8 Proposed Timetable & Map

WEEKDAYS & SATURDAYS | ROUTE 8

	Shelton to Brinnon								
	Mond	lay - Fr	iday S	ervice					
Transit-Community Center (T-CC)	North 13th St @ Olympic College	Walmart @ Wallace Kneeland	Hwy 101 @Twin Totems	Hoodsport Visitors Center	Triton Cove State Park				
0	e	€	4	6					
8:10	8:17	8:20	8:30	8:40	9:10				
2:10	2:17	2:20	2:30	2:40	3:10				
	Saturday Service								
7:00	7:07	7:10	7:20	7:30	8:00				
5:30	5:37	5:40	5:50	6:00	6:30				

Brinnon to Shelton Monday - Friday Service									
Triton Cove State Park	Hoodsport Visitors Center	Hwy 101 @ Twin Totems	Walmart@ WallaceKneeland	Transit-Community Center (T-CC)					
6	6	4	©	0					
9:15	9:45	9:55	10:10	10:20					
3:20	3:50	4:00	4:15	4:25					
	Saturday Service								
8:10	8:40	8:50	9:05	9:15					
6:40	7:10	7:20	7:35	7:45					



Route 9 Draft/Proposed Changes

 Minor timepoint adjustment to make a positive connection with the Route 6 from Olympia.

WEEKDAYS | ROUTE 9

	Shelton - Central Loop Monday - Friday Service								
Transit-Community Center (T-CC)	Tobin Ave & E Poplar St	Wallace Kneeland @ Walmart	W Sentry Dr. @ Senior Center	Transit-Community Center (T-CC)	Tobin Ave & E Poplar St	North 13th St @ Olympic College			
0	0	€	0	0	0	6			
8:10	8:16	8:28	8:35	8:41					
10:45	10:51	11:03	11:10	11:16					
12:45	12:51	1:03	1:10	1:16	1:22	1:31			
3:30	3:36	3:48	3:55	4:01	4:07	4:16			

Proposed/Draft Regional Commuter Route Timetable

WEEKDAYS

Regional Commuter

	Monday - Friday Service									
Bremerton Ferry Terminal	Gorst / Hwy 3 @ Jimmy D's	NE Old Clifton Ln @ Bill Hunter Park	Belfair Assembly of God Park & Ride	Port of Allyn Hwy 3 & Drum St	Grapeview Fire Station	Pickering Rd Park & Ride	Transit-Community Center (T-CC)	Kamilche Transit Center	Olympia Transit Center	
							5:10RX	5:25	5:50	
4:40RX		5:10	5:13	5:20		5:35	6:00	6:15	6:40	
6:15++	נ	6:50**	6:53	7:00	7:07	7:23	7:45RX	8:00	8:25	
4:10	נ	4:55X	4:58	5:05		5:20	5:35*			
5:30	נ	6:05X	6:08	6:15		6:30	6:45			

^{*} See regular Route 6 at 5:35

WEEKDAYS

Regional Commuter

	Monday - Friday Service									
Olympia Transit Center	Kamilche Transit Center	Transit-Community Center (T-CC)	Pickering Rd Park & Ride	Grapeview Fire Station	Port of Allyn Hwy 3 & Drum St	Belfair Assembly of God Park & Ride	NE Old Clifton Ln @ Bill Hunter Park	Old Belfair Hwy @ Bear Creek Store	Hwy3 Sinclair Plaza	Bremerton FerryTerminal
						4:10RX	4:13			4:35
		4:50RX	5:05		5:18	5:26	5:30	3	3	6:10
5:50RX	6:15	6:40**	6:55	6:55	7:08		7:33++			
5:10X	5:35	5:50								
6:05RX	6:30	6:50	7:05		7:18	7:26	7:30			

⁺⁺ See regular Route 3 at 7:50 to Bremerton

⁺⁺ Regular Route 3

^{**} Regular Route 1

^{3 =} Call request required for pick-up

X = Express Service

RX = Regional Express

^{**} Regular Route 1

I = Call request required for pick-up

X = Express Service

RX = Regional Express

Regional Express Route Map

